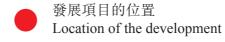


摘錄自地政總署測繪處於2023年2月24日在6,900呎飛行高度拍攝之鳥瞰照片,編號為E188665C。 Extracted from the aerial photograph taken by the Survey and Mapping Office of Lands Department at a flying height of 6,900 feet, Photo No. E188665C, dated 24th February 2023.

香港特別行政區政府地政總署測繪處©版權所有,未經許可,不得複製。

Survey and Mapping Office, Lands Department, The Government of HKSAR ©Copyright reserved – reproduction by permission only.



## 備註 Notes:


因技術原因(例如發展項目之不規則形狀),鳥瞰照片所顯示之範圍多於《一手住宅物業銷售條例》所要求顯示的範圍。

Due to technical reasons (such as the irregular shape of the Development), the aerial photograph has shown more than the area required under the Residential Properties (First-hand Sales) Ordinance.

賣方亦建議準買方到有關發展地盤作實地考察,以對該發展地盤、其周邊地區環境及附近的公共設施有較佳了解。

The Vendor also advises prospective purchasers to conduct an on-site visit for a better understanding of the development site, its surrounding environment and the public facilities nearby.

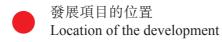




摘錄自地政總署測繪處於2023年9月20日在6,900呎飛行高度拍攝之鳥瞰照片,編號為E207031C。 Extracted from the aerial photograph taken by the Survey and Mapping Office of Lands Department at a flying height of 6,900 feet, Photo No. E207031C, dated 20th September 2023.

香港特別行政區政府地政總署測繪處©版權所有,未經許可,不得複製。

Survey and Mapping Office, Lands Department, The Government of HKSAR ©Copyright reserved – reproduction by permission only.



## 備註 Notes:


因技術原因(例如發展項目之不規則形狀),鳥瞰照片所顯示之範圍多於《一手住宅物業銷售條例》所要求顯示的範圍。

Due to technical reasons (such as the irregular shape of the Development), the aerial photograph has shown more than the area required under the Residential Properties (First-hand Sales) Ordinance.

賣方亦建議準買方到有關發展地盤作實地考察,以對該發展地盤、其周邊地區環境及附近的公共設施有較佳了解。

The Vendor also advises prospective purchasers to conduct an on-site visit for a better understanding of the development site, its surrounding environment and the public facilities nearby.

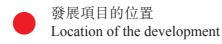




摘錄自地政總署測繪處於2023年9月20日在6,900呎飛行高度拍攝之鳥瞰照片,編號為E207032C。 Extracted from the aerial photograph taken by the Survey and Mapping Office of Lands Department at a flying height of 6,900 feet, Photo No. E207032C, dated 20th September 2023.

香港特別行政區政府地政總署測繪處©版權所有,未經許可,不得複製。

Survey and Mapping Office, Lands Department, The Government of HKSAR ©Copyright reserved – reproduction by permission only.



## 備註 Notes:

因技術原因(例如發展項目之不規則形狀),鳥瞰照片所顯示之範圍多於《一手住宅物業銷售條例》所要求顯示的範圍。

Due to technical reasons (such as the irregular shape of the Development), the aerial photograph has shown more than the area required under the Residential Properties (First-hand Sales) Ordinance.

賣方亦建議準買方到有關發展地盤作實地考察,以對該發展地盤、其周邊地區環境及附近的公共設施有較佳了解。

The Vendor also advises prospective purchasers to conduct an on-site visit for a better understanding of the development site, its surrounding environment and the public facilities nearby.