




摘錄自地政總署測繪處於2022年3月8日在6,900呎飛行高度拍攝之鳥瞰照片,編號為E152829C。 Adopted from part of the aerial photograph taken by the Survey and Mapping Office of the Lands Department at a flying height of 6,900 feet, Photo No.E152829C dated 8th March 2022.

資料/地圖/鳥瞰照片由空間數據共享平台提供,香港特別行政區政府為知識產權擁有人。

The Data/Map/Aerial Photograph is/are provided by the CSDI Portal and intellectual property rights are owned by the Government of the HKSAR.

備註: 因技術性問題,此鳥瞰照片所顯示的範圍超過《一手住宅物業銷售條例》的規定。

Note: Due to technical reasons, this aerial photograph has shown more than the area required under the Residential Properties (First-hand Sales) Ordinance.



摘錄自地政總署測繪處於2023年12月28日在2,000呎飛行高度拍攝之鳥瞰照片,編號為E214282C。

Adopted from part of the aerial photograph taken by the Survey and Mapping Office of the Lands Department at a flying height of 2,000 feet, Photo No.E214282C dated 28th December 2023.

資料/地圖/鳥瞰照片由空間數據共享平台提供,香港特別行政區政府為知識產權擁有人。


The Data/Map/Aerial Photograph is/are provided by the CSDI Portal and intellectual property rights are owned by the Government of the HKSAR.

備註: 因技術性問題,此鳥瞰照片所顯示的範圍超過《一手住宅物業銷售條例》的規定。

Note: Due to technical reasons, this aerial photograph has shown more than the area required under the Residential Properties

(First-hand Sales) Ordinance.





香港特別行政區政府地政總署測繪處版權所有,未經許可,不得複製。

Survey and Mapping Office, Lands Department, The Government of HKSAR © Copyright reserved – reproduction by permission only.

摘錄自地政總署測繪處於2023年12月28日在2,000呎飛行高度拍攝之鳥瞰照片,編號為E214707C。 Adopted from part of the aerial photograph taken by the Survey and Mapping Office of the Lands Department at a flying height of 2,000 feet, Photo No.E214707C dated 28th December 2023.


資料/地圖/鳥瞰照片由空間數據共享平台提供,香港特別行政區政府為知識產權擁有人。

The Data/Map/Aerial Photograph is/are provided by the CSDI Portal and intellectual property rights are owned by the Government of the HKSAR.

備註: 因技術性問題,此鳥瞰照片所顯示的範圍超過《一手住宅物業銷售條例》的規定。

Due to technical reasons, this aerial photograph has shown more than the area required under the Residential Properties

(First-hand Sales) Ordinance.



摘錄自地政總署測繪處於2023年12月28日在2,000呎飛行高度拍攝之鳥瞰照片,編號為E214704C。

Adopted from part of the aerial photograph taken by the Survey and Mapping Office of the Lands Department at a flying height of 2,000 feet, Photo No.E214704C dated 28th December 2023.

資料/地圖/鳥瞰照片由空間數據共享平台提供,香港特別行政區政府為知識產權擁有人。

The Data/Map/Aerial Photograph is/are provided by the CSDI Portal and intellectual property rights are owned by the Government of the HKSAR.

備註: 因技術性問題,此鳥瞰照片所顯示的範圍超過《一手住宅物業銷售條例》的規定。

Due to technical reasons, this aerial photograph has shown more than the area required under the Residential Properties

(First-hand Sales) Ordinance.



摘錄自地政總署測繪處於2024年3月19日在3,000呎飛行高度拍攝之鳥瞰照片,編號為E219785C。

Adopted from part of the aerial photograph taken by the Survey and Mapping Office of the Lands Department at a flying height of 3,000 feet, Photo No.E219785C dated 19th March 2024.

資料/地圖/鳥瞰照片由空間數據共享平台提供,香港特別行政區政府為知識產權擁有人。

The Data/Map/Aerial Photograph is/are provided by the CSDI Portal and intellectual property rights are owned by the Government of the HKSAR.

備註: 因技術性問題,此鳥瞰照片所顯示的範圍超過《一手住宅物業銷售條例》的規定。

Note: Due to technical reasons, this aerial photograph has shown more than the area required under the Residential Properties